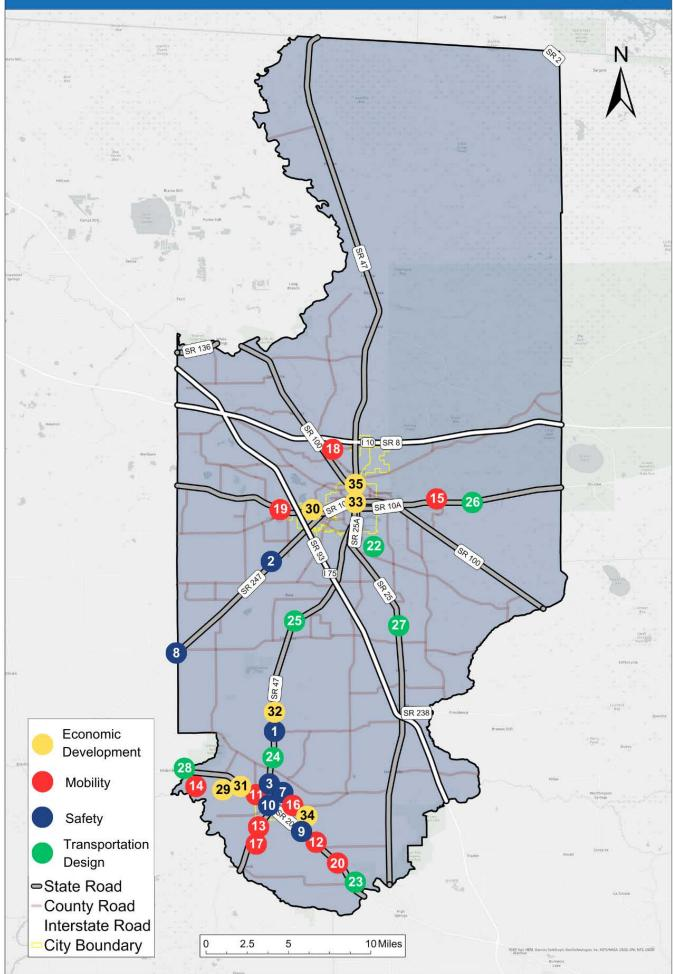
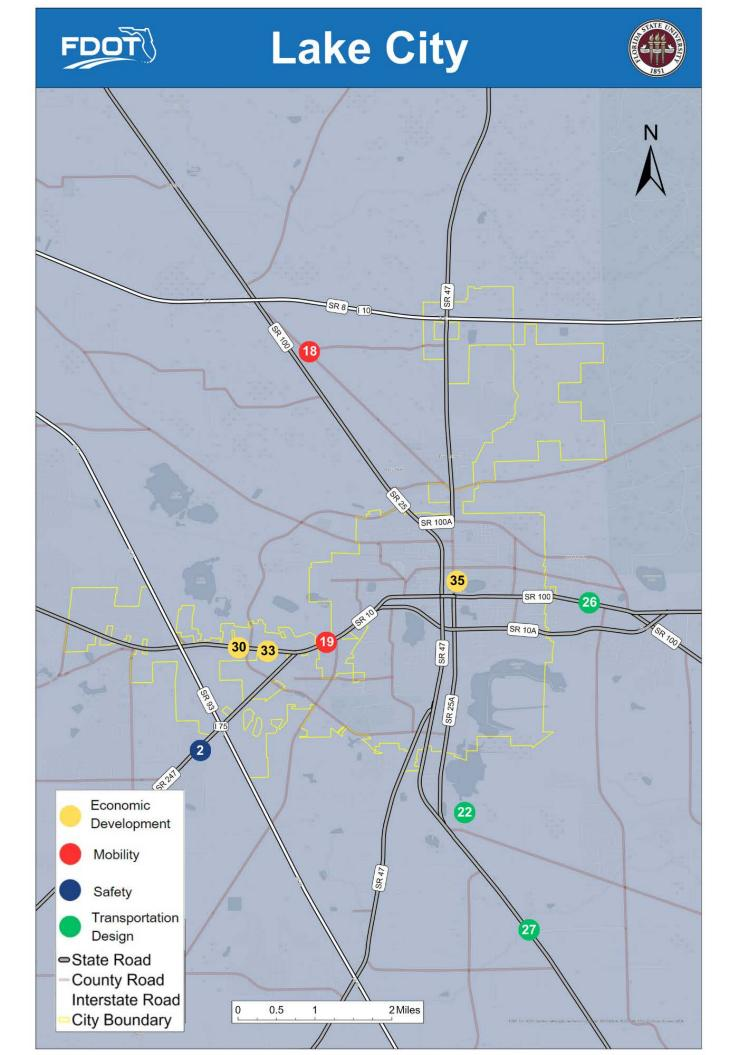
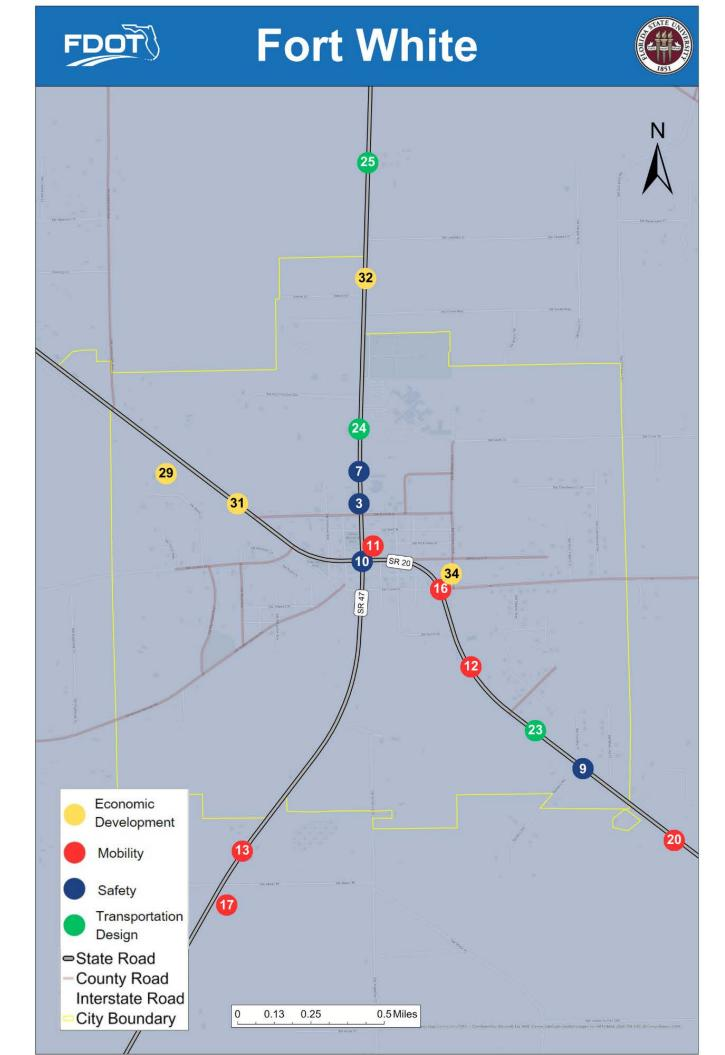


## **Columbia County**









## **Final Ranking of Potential Projects:**

Please rank the potential projects listed below based on your preference. Feel free to add additional comments in the space provided. Maps are provided for reference. If you would like to add a new project, please fill out a slip of paper and place the project in the comment bucket.

If you would like to receive a final list of ranked projects based on community response, please fill out the exit ticket on page 4 and return it to a member of our team.

Map Reference Number	Potential Project	Rank	Additional Comments
1	Caution lights or signals at: Options: SR 47 and SW Herlong St. Other 4-way junctions along SR 47 and SR 25 (US Hwy 41)		
2	Construct a sidewalk/multi-use trail along SR 247 from I-75 to CR 240		
3	Construct/improve sidewalks along SR 47 between Fort White and Fort White High School		
4	Create a Non-Motorized Transportation Master Plan for Columbia County		
5	Create a Safe Walk to School Master Plan and Program		
6	Create an Intelligent Systems Master Plan to enhance Columbia County's transportation management system		
7	Install speed bumps in school zones along SR 47		
8	Introduce traffic signals at hazardous intersections, such as SR 247 and CR 240		
9	Reduce speed limits on SR 20 within Fort White city limits (near SW Blue Jay Ct)		
10	Update sidewalks at the intersection of SR 27 and SR 47 to be American Disabilities Act compliant		

Map Reference Number	Potential Project	Rank	Additional Comments
11	Construct a turning lane at the intersection of SR 47 and SR 20 (US 27)		
12	Construct bike lanes along SR 20		
13	Construct bike lanes on SR 47, South of Fort White		
14	Construct turn lane on SR 20 to access SW Riverside Ave		
15	Construct turn lanes and traffic signals at the intersection of SR 10 (US 90) and Bill Barts St		
16	Construct turning lanes along CR 18 and SR 20 (US 27)		
17	Create a multi-use pathway from the Santa Fe River Bridge to the SR 47 and SR 20 (US 27) intersection in Fort White		
18	Extend Bell Road to connect with SR 25 (US Hwy 41)		
19	Install protected bike lanes along SR 10 (US 90)		
20	Install turn lanes on SR 20 (US 27) between Fort White and High Springs		
21	Provide public transport in Lake City & Fort White		
22	Construct a bypass road around Columbia High School		
23	Create a needs assessment for turn lanes along SR 20 (US 27), between Junction Rd and SW Mapleton St.		

Map Reference Number	Potential Project	Rank	Additional Comments
24	Implement pedestrian crosswalks on SR 47		
25	Increase capacity of SR 47 between Fort White and Lake City to include road widening, shoulder buffers, sidewalks and/or multi-use pathways		
26	Install additional street lighting along SR 20 (US 27) and SR 10 (US 90)		
27	Install streetlights or reflectors along SR 25		
28	Widen bridges near public parks on SR 20 (US 27)		
29	Add shade to the existing O'Leno to Ichetucknee Trail along SR-20 for ecotourism		
30	Add sidewalk and mid-block crossing on SR 10 (near Walmart)		
31	Bike lanes connecting the area's springs along SR 47 and SR 20 in Fort White for ecotourism		
32	Expand the O'Leno to Ichetucknee Trail network to connect with Lake City via SR 47 for ecotourism		
33	Improve ingress/egress from several major shopping plazas along SR-10 (US 90)		
34	Improve parking on CR 18 and SR 20 (US 27) for businesses		
35	Increase width on street parking stalls in downtown Lake City		

Exit Ticket:	
Name:	-
Email:	
Additional Comments for Meeting:	
How did you hear about this meeting?	